

4 July 2023

SIGNIFICANT GOLD EXPLORATION RESULTS CONTINUE

Highlights

North Laverton Gold Project, Western Australia

Significant gold mineralisation from Bullseye's resource exploration program on the Boundary and Neptune Prospects continues to demonstrate upside potential:

- 15m @ 5.91g/t Au from 291m (RCDD23BDY022);
- 43m @ 1.17g/t Au from 253m (RC23BDY065);
- 7.08m @ 6.91g/t Au from 329m (RCDD22BDY001); and
- 8.88m @ 5.06g/t Au from 313m (RCDD23BDY059).

The current program follows the previously completed high-grade intersections which include:

- 5m @ 60.25g/t Au from 171m (WDDH8) Boundary Prospect;
- 45m @ 6.07g/t Au from 73m (BDRC058) Boundary Prospect;
- 27m @ 9.34g/t Au from 153m (BDRC035) Boundary Prospect;
- 53m @ 3.44g/t Au from 66m (WRC17) (EOH) Boundary Prospect;
- 22m @ 4.87g/t Au from 17m (NPRD0056) Neptune Prospect;
- 26m @ 6.95g/t Au from 40 (NPRD0039) Neptune Prospect;
- 16m @ 10.10g/t Au from 63m (NPRD0026) Neptune Prospect; and
- 9m @ 9.44g/t Au from 82m (NPRD0078) Neptune Prospect.

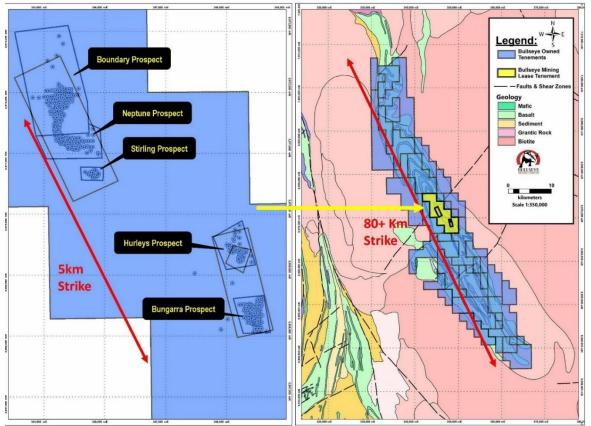
The above results will be integrated into a resource update for the Boundary, Neptune and Bungarra prospects expected in the second half of 2023.

North Laverton Gold Project Resource Drill Program

Bullseye's North Laverton Gold Project consists of 36 exploration licences (including 5 applications) and 4 mining licences covering the majority of the Dingo Range greenstone belt with more than 800km² of tenure (refer Figure 1) and has the potential to host multiple standalone deposits or satellite deposits to supply additional ore to a central mill. It includes the gold mineralised prospects of Boundary, Neptune, Stirling, Hurleys and Bungarra extending over a 6.4km strike length.

Ground Floor, 1110 Hay Street WEST PERTH WA 6005 P.O. Box 1384 WEST PERTH WA 6872 ACN: 118 431 736 www.bullseyemining.com.au

Figure 1 | North Laverton Tenement Map with the prospect locations



Drilling results to date (current and historical) continue to demonstrate the continuity of mineralisation at depth and along strike. These results have given Bullseye the confidence to accelerate the exploration program by increasing drilling capacity to generate an updated resource during the second half of 2023 with the goal of commencing development activities in 2024.

During the initial stages of the program, drilling was limited to a single RC drill rig. A diamond rig was mobilised and commenced double shifting during the March 2023 quarter. A third drill rig (RC) is expected to mobilise to site to continue escalating drilling capacity shortly.

To date 339 collars (43,327m) of the 98,000m resource definition program has been completed of which 137 collars (27,855m) has been since Emerald Resources NL acquired a controlling interest in Bullseye. Assays for in excess of 2,000m of drilling are pending.

The initial drilling has focussed on the Boundary and Neptune prospects of the Boundary-Bungarra mineralised trend (refer Figure 2) with highlighted significant results including:

- 12m @ 4.94g/t from 62m including 1m @ 9.07g/t from 69m and 1m @ 42.90g/t from 72m (RC22NPT003)⁽¹⁾;
- 15m @ 2.48g/t from 108m including 1m @ 7.39g/t from 116m and 2m @ 7.79g/t from 118m (RC22NPT004)⁽¹⁾;
- 13m @ 2.54g/t from 76m including 1m @ 19.30g/t from 81m (RC22BDY001)⁽¹⁾;
- 9m @ 7.35g/t from 59m including 1m @ 58.27g/t from 61m and 1m @ 16.02g/t from 73m (RC22NPT027)⁽²⁾;
- 38m @ 1.65g/t from 56m including 1m @ 16.60g/t from 92m (RC22BDY009)⁽²⁾;
- 14m @ 2.37g/t from 115m including 4m @ 4.63g/t from 117m (RC22NPT020)⁽²⁾;
- 5m @ 6.33g/t from 100m including 2m @ 14.70g/t from 100m (RC22BDY016)⁽²⁾;
- 14m @ 1.98g/t Au from 49m (RC23BDY029)⁽³⁾;
- 4m @ 7.12g/t Au from 22m including 1m @ 25.97g/t Au from 25m (RC23BDY047)⁽³⁾;
- 15m @ 1.13g/t Au from 76m (RC23BDY051)⁽³⁾;
- 5m @ 3.23g/t Au from 54m including 1m @ 14.34g/t Au from 58m (RC23BDY031)⁽³⁾; and
- 3m @ 5.13g/t Au from 352m including 1m @ 13.30g/t Au from 354m (RCDD23BDY041)⁽³⁾.

Recently returned results are from the current RC and diamond drilling program, targeting the untested northern edge of the Boundary Prospect which include:

- 15m @ 5.91g/t Au from 291m (RCDD23BDY022)⁽⁴⁾;
- 43m @ 1.17g/t Au from 253m (RC23BDY065)⁽⁴⁾;
- 7.08m @ 6.91g/t Au from 329m (RCDD22BDY001)⁽⁴⁾; and
- 8.88m @ 5.06g/t Au from 313.12m (RCDD23BDY059)⁽⁴⁾.

Note: (1) Refer Emerald Resources ASX announcement 7 October 2022; (2) Refer Emerald Resource ASX announcement 21 January 2023; (2) Refer Emerald Resources ASX announcement 28 April 2023; (4) Refer Appendix One

This wide, high-grade zone of mineralisation has a northly plunge and confirms the continuity of the mineralisation at depth. The area north of these intercepts is untested, further drilling has been planned to further explore along strike (refer Figures 2, 3, 4 and 7).

Results from drilling to date, continue to delineate mineralised high-grade structures. Historically, drilling has only tested to ~120m vertical depth (average). Mineralisation remains open at depth and along strike across all prospects (refer Figures 2, 3, 4, 5, 6 and 7).

Figure 2 | Boundary and Neptune Drill collars with recent (in black – refer to Appendix One) and previously announced (in blue) significant results (Plan view)

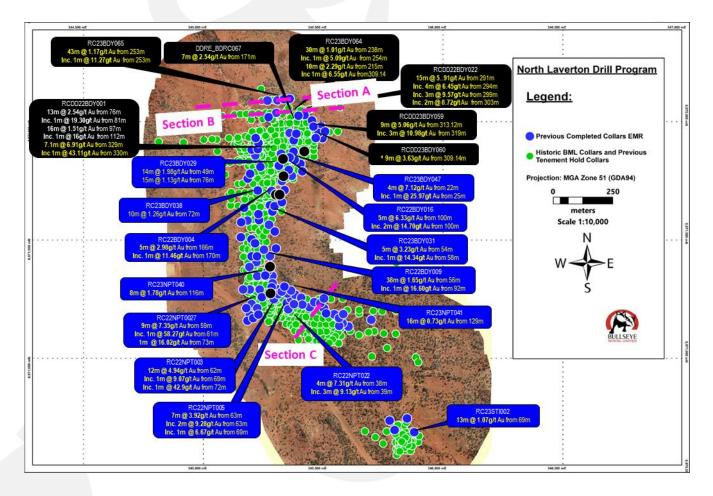


Figure 3 | Cross section of northern most section of the boundary prospect showing wide, high grade zones of continuous mineralisation which is untested at depth and to the north of this section. Black drill traces are historic drilling and Red drill traces are drilling completed recently Figure 4 | Cross section 50m south of the cross section shown in Figure 3 in the boundary prospect showing wide, high grade zones of continuous mineralisation which is untested at depth. Black drill traces are historic drilling and Red drill traces are drilling completed recently

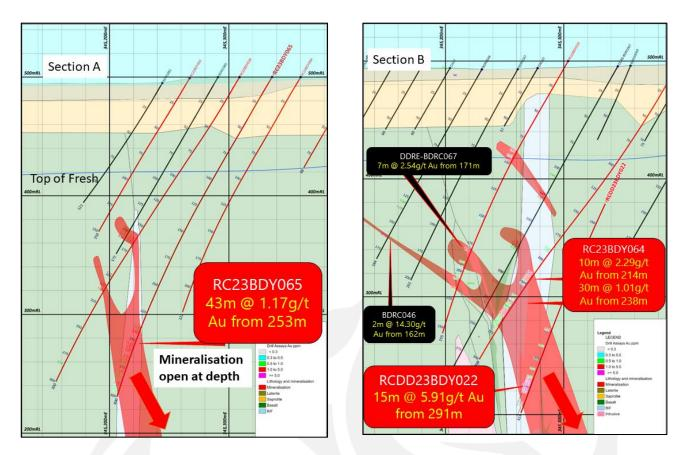
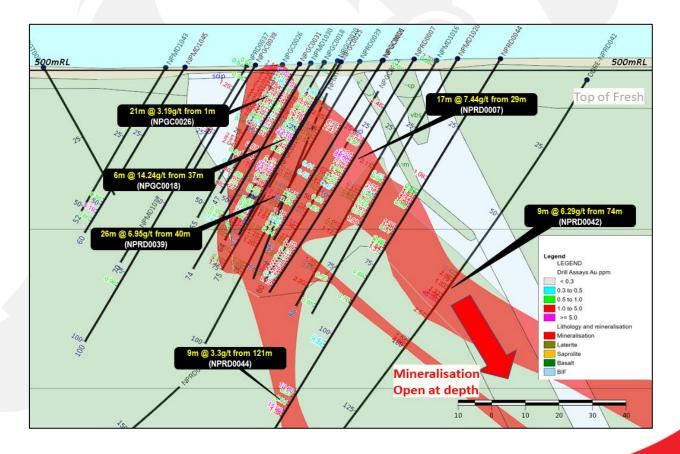


Figure 5 | Typical Cross section of Neptune prospect showing wide, high-grade zones of continuous mineralisation, with existing drilling limited to ~80m depth



North Laverton Project Historic Significant Intersections

Bullseye's current resource drill program is designed to test the strike and down dip extension of historic significant intersections. These previous drill programs include 84,028m (80,684m RC and 3,344m diamond) completed by Bullseye since 2014 and 45,583m of drilling completed by various previous tenement holders (34,695m RC, 4,587m diamond, 432m AC and 5,869m RAB), (refer Figure 6). Drill results highlights from both programs include:

Boundary⁽¹⁾:-

- 5m @ 60.25g/t from 171m (WDDH8);
- 45m @ 6.07g/t from 73m (BDRC058);
- 27m @ 9.34g/t from 153m (BDRC035);
- 53m @ 3.44g/t from 66m (WRC17) (EOH);
- 47m @ 3.42g/t from 93m (BDRD0025);
- 30m @ 5.16g/t from 151m (WDDH10);
- 19m @ 7.89g/t from 58m (BRC1002);
- 8m @ 17.14g/t from 38m (BDRC060);
- 40m @ 3.17g/t from 55m (BDRD0022);
- 27m @ 4.53g/t from 62m (BDRC014);
- 9m @13.55g/t from 42m (WDDH1);
- 30m @ 3.82g/t from 179m (BDRD0043);
- 9m @ 12.55g/t from 42m (WRC23);
- 27m @ 4.07g/t from 62m (BDRD0094).

Neptune⁽²⁾:-

- 22m @ 4.87g/t from 17m (NPRD0056);
- 9m @ 9.44g/t from 82m (NPRD0078);
- 33m @ 3.82g/t from 37m (NPMD1019);
- 15m @ 6.60g/t from 67m (NPMD1007);
- 3m @ 29.85g/t from 45m (NPMD1026);
- 25m @ 5.24g/t from 0m (NPGC0053);
- 40m @ 2.98g/t from 14m (NPGC0025);
- 6m @ 14.24g/t from 37m (NPGC0018);
- 9m @ 9.36g/t from 7m (NPGC0045).

Neptune⁽³⁾:-

- 26m @ 6.95g/t from 40 (NPRD0039);
- 16m @ 10.10g/t from 63m (NPRD0026);
- 17m @ 7.44g/t from 29m (NPRD0007).
- (1) Refer Emerald Resources ASX announcement 7 October 2022.
- (2) Refer Emerald Resources ASX announcement 5 July 2022.
- (3) Refer Emerald Resources ASX announcement 31 January 2023.

Stirling⁽¹⁾:-

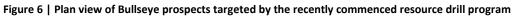
- 26m @ 5.83g/t from 33m (STRD0016);
- 38m @ 2.62 g/t from 16m (SRC7);
- 31m @ 2.75g/t from 35m (STRD0008);
- 27m @ 2.30g/t from 59m (STRD0007);
- 27m @ 2.25g/t from 31m (STRD0019).

Hurleys⁽¹⁾:-

- 12m @3.30g/t from 13m (HRRD0020);
- 12m @ 2.77g/t from 47m (HRRD0050);
- 3m @ 9.00g/t from 62m (HRRD0062);
- 9m @2.27g/t from 64m (HRRD0032).

Bungarra⁽¹⁾:-

- 14m @ 31.46g/t from 33m (LAVRD0126);
- 19m @ 13.41g/t from 32m (DRP495);
- 17m @ 13.28g/t from 49m (LAVRD0132);
- 3m @ 67.37g/t from 30m (BFRC15);
- 5m @ 39.41g/t from 31m (LAVRD0133);
- 9m @ 17.02g/t from 33m (BFRC13);
- 6m @ 23.26g/t from 89m (LAVRD0054);
- 9m @ 15.45g/t from 39m (LAVRD0142);
- 14m @ 9.74g/t from 30m (LAVGW0003);
- 9m @ 14.58g/t from 75m (LAVRD0054);
- 6m @ 19.28g/t from 53m (LAVRD0135).



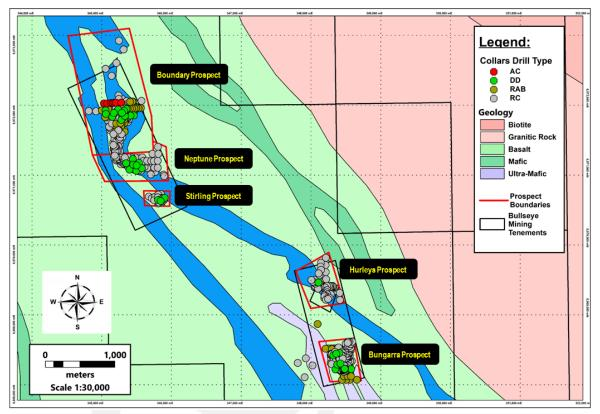
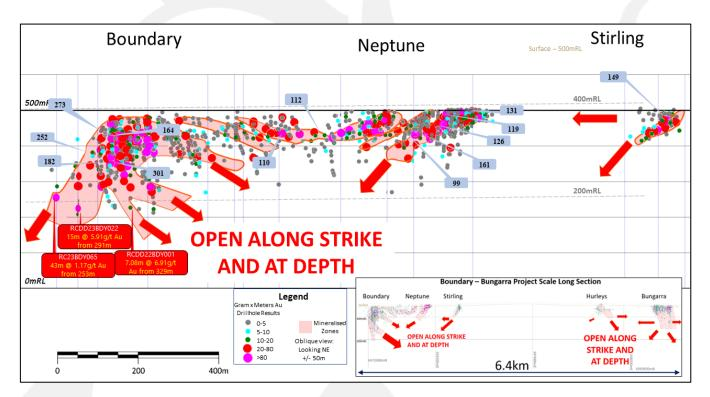


Figure 7 | Long section of North Laverton project with Au gram metre intercepts (with new drill results in red)



Authorised by the Bullseye Board

MORGAN HART Chairman

Competent Persons Statement

The information in this report that relates to Exploration and Drill Results from Bullseye Recent Drilling (Appendix One) is based on information compiled by Mr Keith King, who is an employee of Bullseye's controlling shareholder Emerald Resources NL and who is a Member of The Australasian Institute of Mining & Metallurgy. Mr Keith King has sufficient experience which is relevant to the style of mineralisation and type of deposits under consideration and to the activity which he is undertaking to qualify as a Competent Person as defined in the 2012 Edition of the 'Australasian Code for Reporting of Exploration Results, Mineral Resources and Ore Reserves'. Mr Keith King has reviewed the contents of this release and consents to the inclusion in this announcement of all technical statements based on his information in the form and context in which it appears.



Appendix One | New Drill Results from Neptune and Boundary Resource Drill Program (Bullseye) (>2 gram metre)

Boundary Boundary	RCDD23BDY022		Northing	RL	Azi	Dip	End Depth (m)	From(m)	To (m)	(m)	Gold g/t
Boundary		345,397	6,972,028	495	-60	275	323	291	306	15.0	5.91
Boundary	including							294	298	4.0	6.45
boundary	including RC23BDY065	345,336	6,972,098	500	-60	265	300	299 253	302 296	3.0 43.0	9.57 1.17
	including	345,330	0,972,090	500	-60	205	300	253	296	1.0	1.17
Boundary	RCDD22BDY001	345,360	6,971,852	500	-62	269	357	329	336.08	7.1	6.91
Boundary	including RCDD23BDY059	345,448	6,971,982	497	-60	272	453	330 313.12	331 322	1.0 8.9	43.11 5.06
boundary	including	343,440	0,571,502	157	00	212	-55	319	322	3.0	10.98
Boundary	RC23BDY064	345,396	6,972,050	496	-61	265	300	238	268	30.0	1.01
Boundary	RCDD23BDY034	345,303	6,971,695	496	-61	269	240	142	148	6.0	4.86
-	including							147	148	1.0	22.29
Boundary	RC23BDY064	345,396	6,972,050	496	-61	265	300	214	224	10.0	2.29
Boundary	DDRE-BDRC067	345,346	6,972,046	496	-60	270	300	171	178	7.0	2.54
	including							173.5	174.09	0.6	18.24
Boundary	RCDD23BDY060	345,478	6,971,956	497	-60	274	450	309.14	314.05	4.9	3.63
Neptune	DDRE- NPRD0021	345,207	6,971,280	498	-60	224	162	142.8	146	3.2	3.98
	including							145	146	1.0	10.16
Boundary	RCDD22BDY005	345,469	6,971,934	495	-60	273	402	190	196.15	6.2	1.92
Neptune	RCDD22NPT026	345,285	6,971,303	500	-60	224	280	198.99	218.59	19.6	0.61
Boundary	DDRE-WDDH11-	345,332	6,971,846	496	-61	267	262	107	111	4.0	2.74
,	OS1			500	-60						1.80
Boundary	RC23BDY065	345,336	6,972,098	500		265	300 315	238	244 270	6.0 1.0	11.21
Boundary	RCDD22BDY020	345,272	6,972,022		-60	265		269			
Boundary	RCDD23BDY022	345,397	6,972,028	495	-60	275	323	314	318	4.0	2.43
Boundary	DDRE-BDRD0099 DDRE-	345,241	6,971,371	498	-61	229	253	122.5	129.11	6.6	1.37
Neptune	NPRD0021	345,207	6,971,280	498	-60	224	162	117	125	8.0	1.09
Boundary	RCDD22BDY020	345,272	6,972,022	501	-60	265	315	251	256	5.0	1.81
Neptune	RCDD22NPT026	345,285	6,971,303	500	-60	224	280	186	190	4.0	2.12
Boundary	RC23BDY062	345,388	6,971,952	498	-60	267	300	162	168	6.0	1.14
Boundary	RC23BDY062	345,388	6,971,952	498	-60	267	300	261	263	2.0	3.43
Boundary	RCDD22BDY003	345,318	6,971,695	496	-60	268	228	210.45	211.15	0.7	10.54
Boundary	DDRE-WDDH11- OS1	345,332	6,971,846	496	-61	267	262	90.1	99.1	9.0	0.70
Boundary	RCDD22BDY005	345,469	6,971,934	495	-60	273	402	218	224	6.0	1.03
Boundary	RCDD22BDY005	345,469	6,971,934	495	-60	273	402	230	241	11.0	0.51
Boundary	DDRE-BDRC070	345,298	6,971,539	500	-60	265	246	182	184	2.0	2.73
Boundary	RC23BDY062	345,388	6,971,952	498	-60	267	300	247	253	6.0	0.86
Boundary	RCDD22BDY020	345,272	6,972,022	501	-60	265	315	287	296	9.0	0.53
,						-	-				-
Neptune	RCDD22NPT026	345,285	6,971,303	500	-60	224	280	238	244	6.0	0.71
Boundary	RCDD23BDY034	345,303	6,971,695	496	-61	269	240	125	126	1.0	3.62
Boundary	DDRE-BDRC067	345,346	6,972,046	496	-60	270	300	209	211	2.0	1.57
Boundary	DDRE-BDRC070	345,298	6,971,539	500	-60	265	246	195	201	6.0	0.53
Neptune	DDRE- NPMD1009	345,477	6,971,184	503	-60	218	156	116	122	6.0	0.52
Boundary	DDRE-BDRD0099	345,241	6,971,371	498	-61	229	253	112.89	115	2.1	0.74
Neptune	DDRE- NPRD0067	345,280	6,971,278	499	-60	225	250	225.12	226	0.9	2.00
Boundary	RC23BDY062	345,388	6,971,952	498	-60	267	300	294	295	1.0	2.21
Boundary	RCDD22BDY001	345,360	6,971,852	500	-62	269	357	138	140	2.0	0.83
Boundary	RCDD22BDY001	345,360	6,971,852	500	-62	269	357	210	211	1.0	2.13
Boundary	RCDD22BDY001	345,469	6,971,934	495	-60	203	402	245.2	248	2.8	0.83



										MINING LI	WITED
Boundary	RCDD22BDY020	345,272	6,972,022	501	-60	265	315	221	225	4.0	0.51
Boundary	RCDD22BDY020	345,272	6,972,022	501	-60	265	315	311	312	1.0	1.54
Neptune	RCDD22NPT026	345,285	6,971,303	500	-60	224	280	133	135	2.0	1.03
Neptune	RCDD22NPT026	345,285	6,971,303	500	-60	224	280	166	167	1.0	1.81
Boundary	RCDD23BDY034	345,303	6,971,695	496	-61	269	240	94	95	1.0	1.70
Boundary	RCDD23BDY060	345,478	6,971,956	497	-60	274	450	333	335	2.0	0.78



Appendix Two | JORC Code, 2012 Edition | 'Table 1' Report

Section 1 Sampling Techniques and Data from Recent Drilling at Neptune and Boundary Prospects (Bullseye)

(Criteria in this section apply to all succeeding sections).

Criteria	JORC Code explanation	Commentary
Sampling techniques	 Nature and quality of sampling (eg cut channels, random chips, or specific specialised industry standard measurement tools appropriate to the minerals under investigation, such as down hole gamma sondes, or handheld XRF instruments, etc). These examples should not be taken as limiting the broad meaning of sampling. Include reference to measures taken to ensure sample representivity and the appropriate calibration of any measurement tools or systems used. Aspects of the determination of mineralisation that are Material to the Public Report. In cases where 'industry standard' work has been done this would be relatively simple (eg 'reverse circulation drilling was used to obtain 1 m samples from which 3 kg was pulverised to produce a 30g charge for fire assay'). In other cases, more explanation may be required, such as where there is coarse gold that has inherent sampling problems. Unusual commodities or mineralisation types (eg submarine nodules) may warrant disclosure of detailed information. 	 Standards are inserted in sample batches to test laboratory performance. All Bullseye RC samples were put through a fixed cone splitter at 1m intervals with the sample reduced to between a 2kg to 4kg sample. Diamond core was sampled using half-core where the core is cut in half down the longitudinal axis and sample intervals were determined by the geologist based on lithological contacts, with 80% of the sample intervals being 1 metre in length. In areas of no mineralised (negligible amounts of alteration/sulphides typically present with mineralisation) a 2m composite was submitted. Bullseye drill program used SGS Laboratories, Kalgoorlie for RC and Diamond samples: SGS – samples crushed and milled to <75µm and assayed using fire assay (50g) with additional AAS.
Drilling techniques	 Drill type (eg core, reverse circulation, open-hole hammer, rotary air blast, auger, Bangka, sonic, etc) and details (e.g. core diameter, triple or standard tube, depth of diamond tails, face-sampling bit or other type, whether core is oriented and if so, by what method, etc). 	 A Schramm 685 drill rig is used to drill 5.5-inch RC holes and a UDR1000 rig is used to drill NQ2 Diamond Core. All Bullseye holes were downhole surveyed using a gyroscopic survey tool (a REFLEX GYRO SPRINT-IQ™). A typical downhole survey was taken at 10m depth to the end of hole. All readings showed that down hole deviation was negligible.
Drill sample recovery	 Method of recording and assessing core and chip sample recoveries and results assessed. Measures taken to maximise sample recovery and ensure representative nature of the samples. Whether a relationship exists between sample recovery and grade and whether sample bias may have occurred due to preferential loss/gain of fine/coarse material. 	• RC drill sample recovery averaged better than 99%.
Logging	 Whether core and chip samples have been geologically and geotechnically logged to a level of detail to support appropriate Mineral Resource estimation, mining studies and metallurgical studies. Whether logging is qualitative or quantitative in nature. Core (or costean, channel, etc) photography. The total length and percentage of the relevant intersections logged. 	 All RC chips and diamond core is routinely logged (qualitatively) by a geologist, to record details of regolith (oxidation), lithology, structure, mineralization and/or veining, and alteration. All logging and sampling data are captured into a database, with appropriate validation and security features.
Sub-sampling techniques and sample preparation	 If core, whether cut or sawn and whether quarter, half or all core taken. If non-core, whether riffled, tube sampled, rotary split, etc and whether sampled wet or dry. For all sample types, the nature, quality and appropriateness of the sample preparation technique. Quality control procedures adopted for all subsampling stages to maximise representivity of samples. 	 Most samples are dry and there is no likelihood of compromised results due to moisture. This sample technique is industry norm and is deemed appropriate for the material. All RC samples were put through a fixed cone splitter at 1m intervals with the sample reduced to between a 2kg to 4kg sample. The drilling used SGS Laboratories, Kalgoorlie for RC samples: SGS- samples dried at 105° Celsius,



Criteria	JORC Code explanation	Commentary
Quality of assay	 Measures taken to ensure that the sampling is representative of the in-situ material collected, including for instance results for field duplicate/second-half sampling. Whether sample sizes are appropriate to the grain size of the material being sampled. The nature, quality and appropriateness of the 	 crushed and milled to 85% passing -75µm. Assay was 50g fire assay with AAS finish for gold. All samples are sent to the accredited SGS
data and laboratory tests	 The hatdre, quality and appropriateness of the assaying and laboratory procedures used and whether the technique is considered partial or total. For geophysical tools, spectrometres, handheld XRF instruments, etc, the parametres used in determining the analysis including instrument make and model, reading times, calibrations factors applied and their derivation, etc. Nature of quality control procedures adopted (eg standards, blanks, duplicates, external laboratory checks) and whether acceptable levels of accuracy (ie lack of bias) and precision have been established. 	 All samples are sent to the accelented sos Laboratories, Kalgoorlie 50g fire assay with AAS finish for gold. This method has a lower detection limit of 0.01ppm gold. Industry-standard QAQC protocols are routinely followed for all sample batches sent for assay, which includes the insertion of commercially available pulp CRMs at rate of 1 for every 20 field samples and pulp blanks at a rate of 1 for every 50 field samples. Field duplicates were collected at the rig, directly from the cyclone at a rate of one in every 50 samples for the entire program. QAQC data are routinely checked before any associated assay results are reviewed for interpretation. All assay data, including internal and external QA/QC data and control charts of standard, replicate and duplicate assay results, are communicated electronically.
Verification of sampling and assaying	 The verification of significant intersections by either independent or alternative company personnel. The use of twinned holes. Documentation of primary data, data entry procedures, data verification, data storage (physical and electronic) protocols. Discuss any adjustment to assay data. 	 All field data associated with sampling, and all associated assay and analytical results, are archived in a relational database, with industry-standard verification protocols in place. The calculations of all significant intercepts (for drill holes) are routinely checked by senior management. Data verification and validation procedures undertaken included checks on collar position against design and site survey collar pick-ups by Licenced on site surveyors. Hole depths were cross-checked in the geology logs, down hole surveys, sample sheets and assay reports to ensure consistency. All down hole surveys were exposed to rigorous QAQC and drill traces were plotted in 3D for validation and assessment of global deviation trends.
Location of data points	 Accuracy and quality of surveys used to locate drill holes (collar and down-hole surveys), trenches, mine workings and other locations used in Mineral Resource estimation. Specification of the grid system used. Quality and adequacy of topographic control. 	 The grid system used is MGA_94. The creation of the topographic surface is based on a site survey pick-up in March 2014 by GEMS (Glockner Engineering and Mining Services, licenced Australian surveyors) and again in July 2014, August 2015 and August 2017 of all drill holes and surface contour points in GDA_94. To date the collars of holes drilled have been picked up by a hand GPS. Although it is the intention to use a licenced surveyor with DGPS equipment to pick up the collars before any resource calculation. All Bullseye drill holes were downhole surveyed using a gyroscopic survey tool (a REFLEX GYRO SPRINT-IQ[™]) and are routinely undertaken at ~5m intervals for the drilling
Data spacing and distribution	 Data spacing for reporting of Exploration Results. Whether the data spacing and distribution is sufficient to establish the degree of geological and grade continuity appropriate for the Mineral Resource and Ore Reserve estimation procedure(s) and classifications applied. Whether sample compositing has been applied. 	 This drill spacing is considered to be sufficient to establish geological and grade continuity appropriate for the declaration of estimates of resources. The drill program adopted a standard sample length of 1.0m.



Criteria	JORC Code explanation	Commentary
Orientation of data in relation to geological structure	 Whether the orientation of sampling achieves unbiased sampling of possible structures and the extent to which this is known, considering the deposit type. If the relationship between the drilling orientation and the orientation of key mineralised structures is considered to have introduced a sampling bias, this should be assessed and reported if material. 	 Drill holes are usually designed to intersect target structures with a "close-to-orthogonal" intercept. Most of the drill holes intersect the mineralised zones at sufficient angle for the risk of significant sampling orientation bias to be low.
Sample security	The measures taken to ensure sample security.	 All RC samples were sampled as single 1m calico samples, each with a unique sample number. These calicos were collected from the drill sites in allotments of 1 tonne bulka bags. These bulka bags were loaded by Bullseye field staff and delivered to SGS Kalgoorlie by road transport supplied by SGS. Zones of waste a sampled as a composite sample using the spear sampling technique. If the composite returns an anomalous value, the individual 1m samples (collected and stored at the time of drilling) are submitted for analysis.
Audits or reviews	 The results of any audits or reviews of sampling techniques and data. 	 All QAQC data are reviewed routinely, batch by batch, and on a quarterly basis to conduct trend analyses, etc. Any issues arising are dealt with immediately and problems resolved before results are interpreted and/or reported.

Section 2 Reporting of Exploration Results from Recent Drilling at Neptune and Boundary Prospects (Bullseye)

(Criteria listed in the preceding section also apply to this section)

Criteria	Explanation	Commentary
Mineral tenement and land tenure status	 Type, reference name/number, location and ownership including agreements or material issues with third parties such as joint ventures, partnerships, overriding royalties, native title interests, historical sites, wilderness or national park and environmental settings. The security of the tenure held at the time of reporting along with any known impediments to obtaining a licence to operate in the area. 	The Bullseye Gold Prospects are 100% held by Bullseye Mining Limited (EMR 60.06%). The tenure is considered to be secure.
Exploration done by other parties	Acknowledgment and appraisal of exploration by other parties.	 Historical drilling was conducted between 1989 – 2005 by companies Julia Mines NL, Eagle Mining NL, Deep Yellow NL and Korab Resources Ltd.
Geology	Deposit type, geological setting and style of mineralisation.	 Geology comprises a basalt country rock and BIF. The Neptune and Boundary prospects are associated with an approximately 45 degree plunging mineralised lode (or sheets) that have formed in association with the basalt/BIF contact, a large antiform structure and a large cross cutting structure. Gold Mineralisation is as shallow as a few metres below surface, extends to some 100m below surface and is open at depth. The weathering profile displays a surface laterite, followed by clay/saprolite weathering predominately in association with the weathered basalt. Saprock is encountered earlier in association with weathered BIF. Global fresh rock is encountered from 70m down hole, but weathering is not well advanced at Neptune and hard saprock and fresh rock are encountered in more shallow horizons.
Drill hole Information	 A summary of all information material to the understanding of the exploration results including a tabulation of the following information for all Material drill holes: easting and northing of the drill hole collar; 	 Details of significant drilling results are shown in Appendix One.



Criteria	Explanation	Commentary
	 elevation or RL (Reduced Level – elevation above sea level in metres) of the drill hole collar; dip and azimuth of the hole; down hole length and interception depth; hole length. If the exclusion of this information is justified on the basis that the information is not Material and this exclusion does not detract from the 	
	understanding of the report, the Competent Person should clearly explain why this is the case.	
Data aggregation methods	 In reporting Exploration Results, weighting averaging techniques, maximum and/or minimum grade truncations (eg cutting of high grades) and cut-off grades are usually Material and should be stated. Where aggregate intercepts incorporate short lengths of high grade results and longer lengths of low grade results, the procedure used for such aggregation should be stated and some typical examples of such aggregations should be shown in detail. The assumptions used for any reporting of metal equivalent values should be clearly stated. 	 No high grade top cuts have been applied. The reported significant intersections in Appendix One are above 2 gram metre intersections and allow for up to 4m of internal dilution with a lower cut trigger values of greater than 0.5g/t.
Relationship between mineralisation widths and intercept lengths	 These relationships are particularly important in the reporting of Exploration Results. If the geometry of the mineralisation with respect to the drill hole angle is known, its nature should be reported. If it is not known and only the down hole lengths are reported, there should be a clear statement to this effect (eg 'down hole length, true width not known'). 	• All reported intersections are down hole lengths. True widths are unknown and vary depending on the orientation of target structures.
Diagrams	 Appropriate maps and sections (with scales) and tabulations of intercepts should be included for any significant discovery being reported These should include, but not be limited to a plan view of drill hole collar locations and appropriate sectional views. 	Appropriate maps and sections are included in the body of this release.
Balanced reporting	 Where comprehensive reporting of all Exploration Results is not practicable, representative reporting of both low and high grades and/or widths should be practiced to avoid misleading reporting of Exploration Results. 	• All significant drilling results being intersections with a minimum 2 gram metre values are reported in Appendix One.
Other substantive exploration data	 Other exploration data, if meaningful and material, should be reported including (but not limited to): geological observations; geophysical survey results; geochemical survey results; bulk samples – size and method of treatment; metallurgical test results; bulk density, groundwater, geotechnical and rock characteristics; potential deleterious or contaminating substances. 	 Surface geological mapping and detailed structural interpretation have helped inform the geological models.
Further work	 The nature and scale of planned further work (eg tests for lateral extensions or depth extensions or large-scale step-out drilling). Diagrams clearly highlighting the areas of possible extensions, including the main geological interpretations and future drilling areas, provided this information is not commercially sensitive. 	 Additional drilling programs are being planned across all exploration licences.